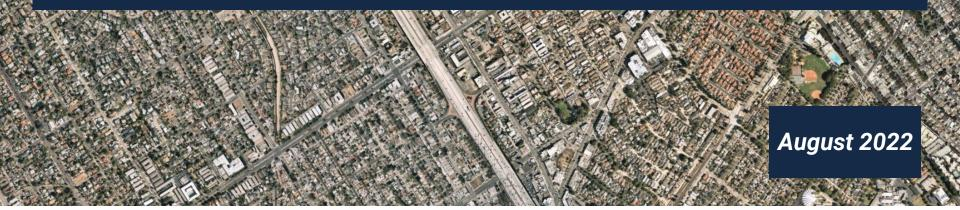
# Venice Boulevard Safety & Mobility Project

Venice Boulevard, Lincoln Blvd- National Blvd













#### **Presentation Agenda**

- 1. Background
- 2. Project Area
- 3. Existing Conditions
- 4. Possible Configuration
- 5. Timeline and Community Engagement
- 6. Questions & Discussion












## Background














#### Background


















## Venice Blvd Opportunities & Objectives

- Improve traffic safety and reduce fatalities and severe injuries
- Enhance connectivity to jobs, social services, transit and community resources
- Provide alternative modes of transportation (bike, walk, roll, transit)
- Prioritize buses to improve travel times and reliability
- Increase access to Metro E-Line





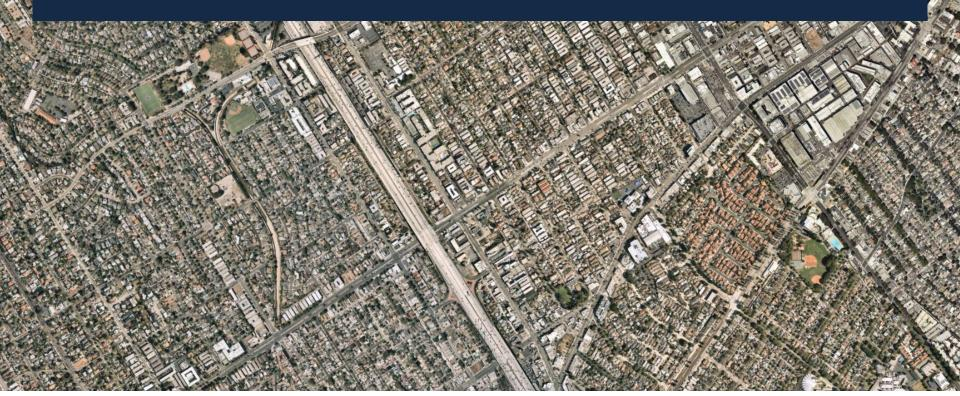








## Project Area







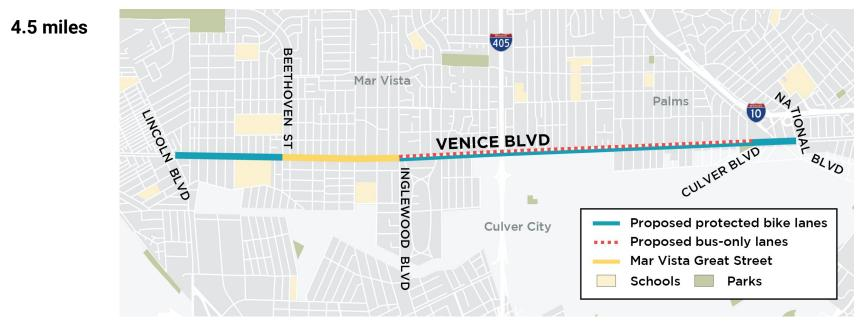






#### **Project Area Overview**

#### Proposed Project Area: Venice Blvd between Lincoln Blvd and National Blvd





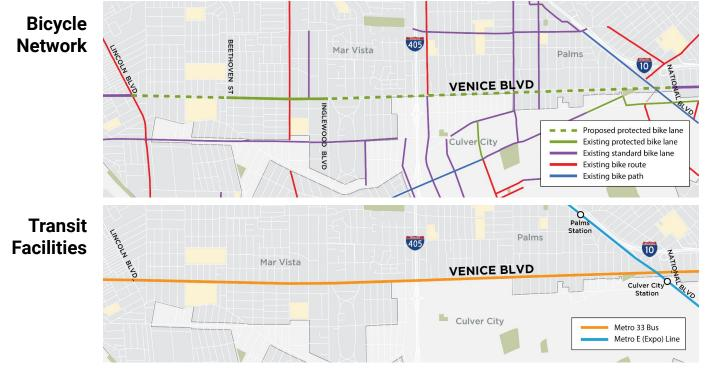








### Bike and Transit Connectivity












## **Existing Conditions**













## Traffic Safety 10 Year Data (2012-2022)



**1205** Collisions

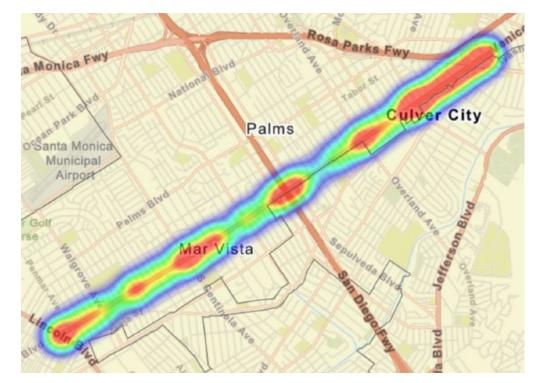


**25%** were walking or riding a bike



PALMS NEIGHBORHOOD COUNCIL

**58 people** were killed or severely injured









### Venice Blvd Metro Ridership

Line 33 Customer Survey Results (Fall 2019)

- **19,500** daily weekday boardings
- 93% are people of color
- 84% in households making less than \$50k/year
- 82% do NOT own a car and rely on bus service
- 98% take Metro at least several times per week














## **Possible Improvements**













### Safety Improvements





New protected bicycle/ mobility lanes Upgraded continental crosswalks












#### Venice Blvd Metro NextGen

- Improve bus speeds by 15% or more
- 15% 20% expected increase in ridership as part of Metro's NextGen improvements





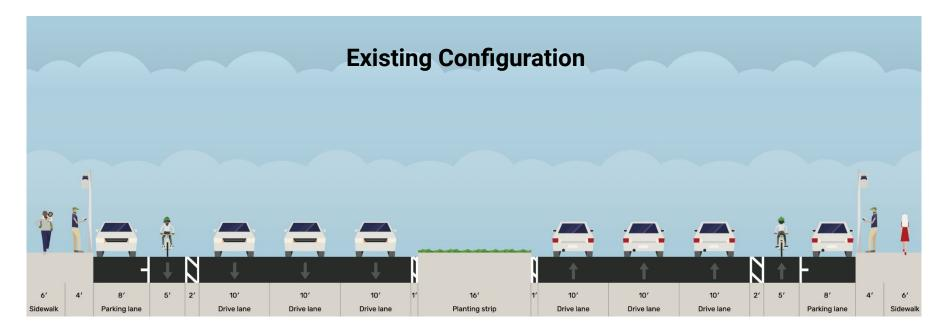








### Venice Blvd Existing Configuration



Parking | Striped bicycle lanes (2 ft buffer Culver- Motor) | 3 travel lanes each direction



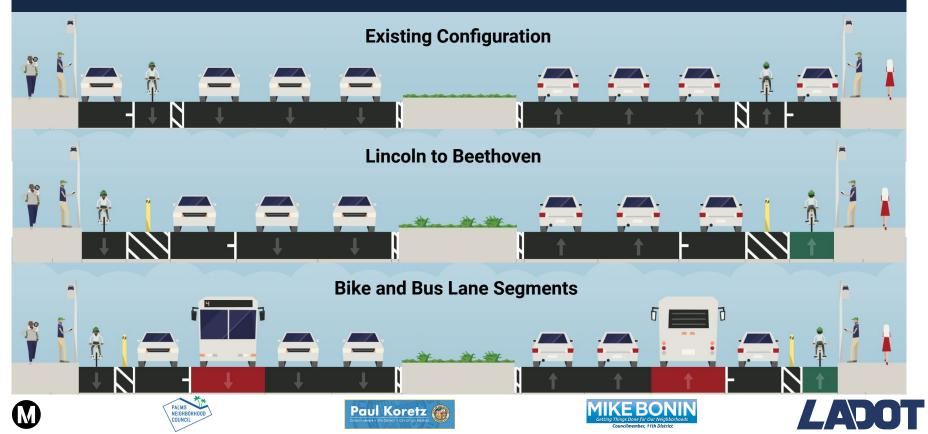




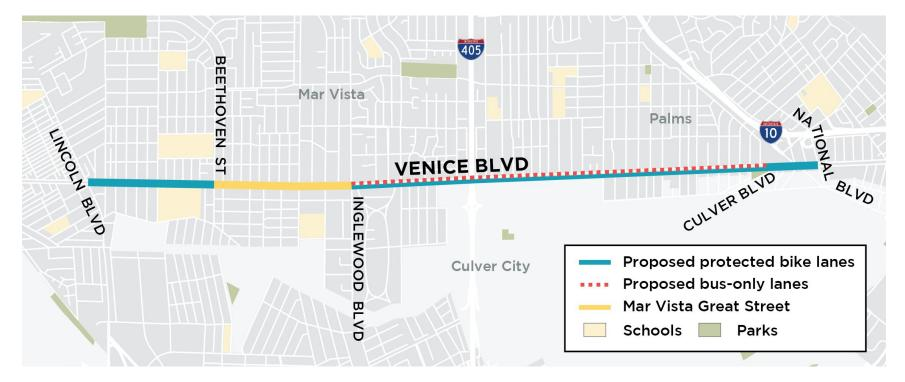




## Venice Blvd Proposed Configuration



#### Venice Blvd Proposed Configuration













## Venice Blvd Proposed Configuration





Credit: Veniceblvdforall



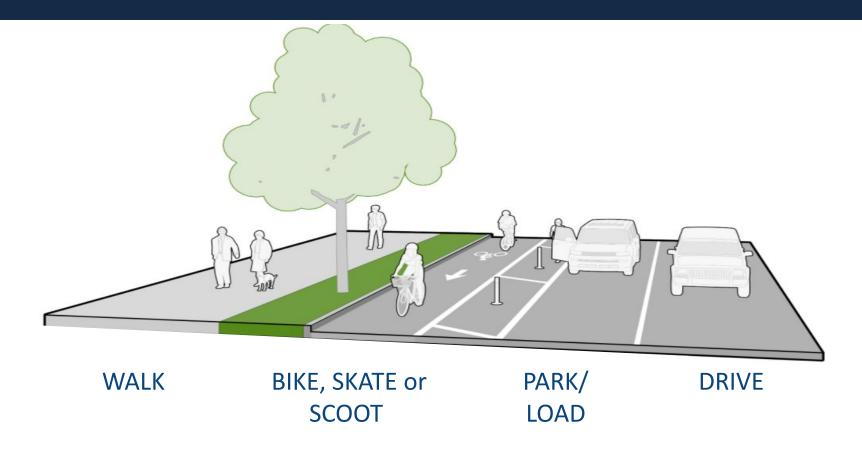




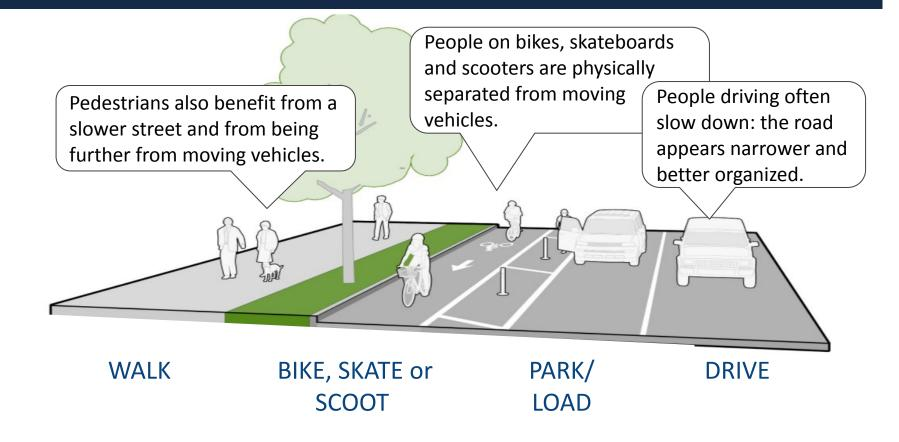




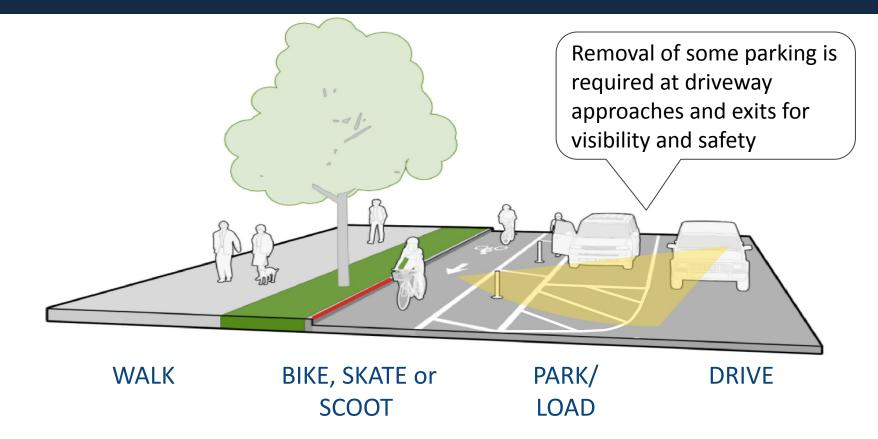
### How Do Protected Bike Lanes Work?



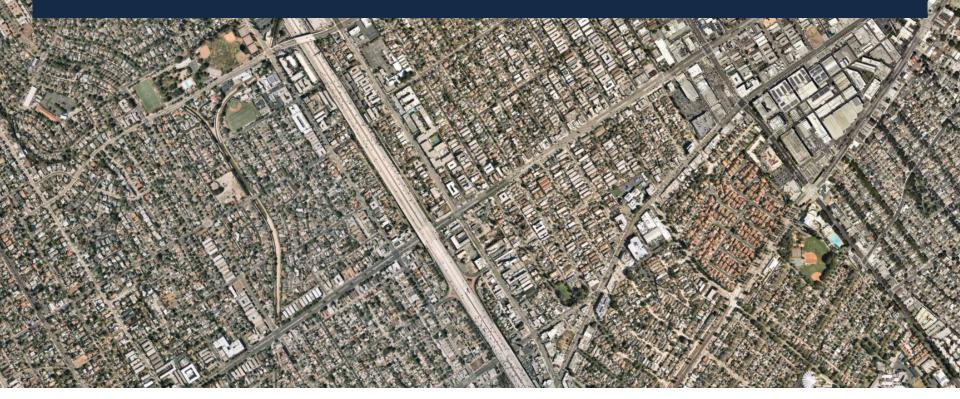
#### Why Are Protected Bike Lanes Safe?



## Parking Considerations



## Timeline & Community Engagement













Project Timeline						
JUNE	JULY	AUG	SEPT	ОСТ	NOV	
Preliminary Engineering, Data Collection + Analysis						
	Engagement					
	<ul> <li>Community briefings &amp; survey launch</li> </ul>	• Events, canvassing & on-the-ground outreach	<ul> <li>Pop-ups, focus groups, continued meetings &amp; on-the-ground outreach</li> </ul>			
		Workshop 8/31	Decision Poir	Final I	Final Design	
			end of September		Implementation	
M	PALMS NEGHEORRHOOD COUNCIL	Paul Koretz	Miles		LADO'	

LADOT

#### Venice Blvd Project Engagement

#### **Tools & Activities - Spaces for Feedback**

July through present:

- Community briefings
  - Schools, faith organizations, non-profits
- Online community survey
- Online feedback map
- Canvassing/flyering
  - Businesses along Venice Blvd
- Bus rider surveys
  - Metro Line 33
- Community events
  - Palms Neighborhood Walk-a-thon (8/13)
- Newsletters, Emails and social media
- Community meetings
  - Neighborhood Council
- Interviews and testimonials





#### Venice Blvd Project Engagement

#### **Tools & Activities - Spaces for Feedback**

Forthcoming through September:

- Ongoing
  - Community canvassing/flyering
    - Businesses along Venice
    - Neighborhoods surrounding Venice Blvd
  - Online community survey
  - Feedback map
  - Community events
    - Farmers markets, Fiesta La Ballona
  - Newsletters, Emails and social media
    - LAnow, Metro Bike Share, local newsletters
- Bus stop canvassing
  - Beginning on 8/22
- Print mailer to 14,000 households (14 mi) along the project area
- Virtual Workshop Save the date: August 31, 2022, 6:30pm
- Community meetings
- On-street Pop-ups



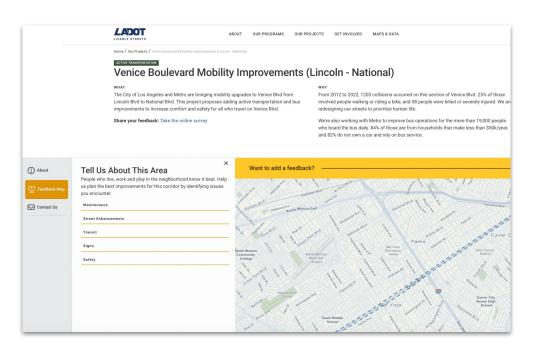


#### Venice Blvd Project Engagement

#### Learn More & Get Involved:

#### Visit LADOTLivableStreets.org/projects/venice

- Take the project survey & sign up for updates
- Add your feedback to the Feedback Map  $\rightarrow$
- Contact us at ladot.active@lacity.org





## **Questions?**

## THANK YOU!

#### Contact us at ladot.active@lacity.org ladotlivablestreets.org